

Maritec Tanker Management Private Limited

Ship File No : N/A Office File No : N/A Form No : N/A Issue : N/A Revision : N/A Rev Date : N/A

Incident Reports Details

Vessel : Aspl	halt Teranga	Defect ID): 198	NCR # : 40/2023	3	ls NO	CR ? : Yes
Defect Details							
During PSC insp	ection on 29.09.2	2023					
The vessel was o	grounded during t Department befor	the maneure the ship	uver to enter the N's departure from	Mangalia Port. The Class Mangalia Port.	Survey Report	t has	to be provided to the
Requisition Cod	de :						
Categories							
Primary :	Incident	Inspe	ctor - Internal :		Vessel Dept	t :	Deck
Secondary:	Procedures not Followed	Inspe	ctor External :		Office Dept	:	Safety
		Inspe	ction Date :				
Applicable Dat	tes						
Date Raised :	29-Sep-2023		ETC: 30-Sep-	2023	Date Comp	oleted	d: 30-Sep-2023
Other Details							
Priority : Norn	nal		Assigned By:	Vessel	Verified By	': N	lawin Khaware
Display in Daily	Meeting? : No)	SFI:		Verified On	n : ′	12/Oct/2023
Causes							
Vessel bottom to	cuhing at the forv	vard part					
Corrective Act	ion						
Underwater surve	ey carried out						
Preventive Act	tion						
Comply with com	pany policy on n	avigationa	al safety				
CONTRIBUTING FACTORS							


Follow Up

On By Follow Up

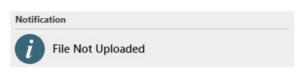
Before & After Pictures

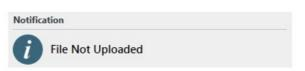
Before After

Incident Reports Details Printed On: 18-Dec-2023 1/4











SEA 3 IAN UNIVAL SERVICE STIL. REG: RO16678027, 1317/259/2004 00, IBAN BUR: RO208RDE1409X20324301400, IBAN RON: RO408RDE1409X20324301400, IBAN RON: RO408RDE1409X20324801400, IBAN ROM: RO408RDE1409X20324801400, IBAN ROADRDE1409X20324801400, IBAN ROADRDE1409X2004801400, IBAN ROADRDE1409X20048014000, IBAN ROADRDE1409X2004801400, IBAN ROADRDE1409X2004801400, IB



SURVEY CONCLUSIONS

Conclusions:

- on port side, starting below the bowthruster, were observed two indentations of approx. 1 m length x 4 cm wide x 3 cm depth and 2 m length x 60 cm wide x 3 cm depth
- multiple scratches were found distributed on the port side of the bottom
- rudder flap has been observed with a 20 cm misalignment, from position zero of the blade, in portsic
 no fractures or holes were observed

Incidents: none.

September 30th, 2023

asile SIMA





SEA STAR DIVING SERVICE SRL

REG. RO 1867/827, J137/259/2004

BAN ROL ROCKSRD 14, 1977/259/2004

BAN ROL ROCKSRD 14, 1977/259/2004

BAN ROL ROCKSRD 14, 1977/2004

Phone: 40, 722 728 603



SURVEY DATA

Scope of survey: as per owne	r's request, at the suspicion t	hat ship has touched ground.				
Date: September 30 th , 2023	Start time: 09.00 hrs. End time: 12.45 hrs.					
	Harbor: Mangalia					
Survey location: Mangalia, iud. Constanta, România	Anchorage: no					
juu. constanța, komania	Offshore: no					
Weather conditions: good	Water conditions: good, te	mp. 25°C, visibility 6 meters				
Comments: presents at the su Mocanu.	rvey were the ship's represen	ntatives and RINA surveyor, Mr. Marius				

BOWTHRUSTER SURVEY

	Grids	port side	good condition		
	Grids	starboard side	good condition		
Thruster	Cathodic protection	present, working			
	Propeller blades	good condition			
	Sea incrustations	ations clear			
Comments: /					

PORT SIDE SURVEY

	PORT SIDE SURVEY								
Antifouling state	Sea incrustations	Deformations	Corrosion	Fractures	Welding	Anodes	Bilge keel	Other	
good condition	no	no	no	no	no visible damages	present, working	good condition	/	
Comments:	Comments: /								

STARBOARD SIDE SURVE

Antifouling state	Sea incrustations	Deformations	Corrosion	Fractures	Welding	Anodes	Bilge keel	Other
good condition	no	no	no	no	no visible damages	present, working	good condition	1
Comments: /								

onge 2 of 5

Notification



File Not Uploaded

Notification



File Not Uploaded

Incident Reports Details Printed On: 18-Dec-2023 3/4



SEA STAR DIVING SERVICE SRL. REG: RO16878027, 1397259/2004 IBAN EUR: RO208RDE 1405V20224801400, IBAN ROK RO468RDE 1405V20224901400, SWIFT: EROBU, BRD Lapuanearu, Constanta, Roman Adress: 15 cpt. Dofris Buggieriu st. bXS, ap.40, 900502, Constanta, Romanio Phone: 460 727 728 603



BOTTOM SURVEY

Antifouling state	Sea incrustations	Deformations	Corrosion	Fractures	Welding	Other	
good condition	no	no	no	no	no visible damages	/	

Comments: On the bottom, at the bow area, on port side, starting below the bowthruster, were observed indentations of approx. I m length x 40 cm wide x 3 cm depth and 2 m length x 60 cm wide x 3 cm depth. Multiple x-rathers were found on the nort side area of the bottom. No fractives or bolder, were observed

SEACHEST

	Gratings	Sea incrustations	Other
Port side	present, in good condition	clear	/
Starboard side	present, in good condition	clear	/
Comments: /			

PROPELLER SURVE

	Blade condition	Fissures	Fractures	Sea incrustations	Other		
Blade A	good	no	no	no	/		
Blade B	good	no	no	no	/		
Blade C	good	no	no	no	/		
Blade D	good	no	no	no	/		
Comments: /							

RUDDER SURVE

RODDER SORVET							
Rudder blade	Fissures	Fractures	Sea incrustations	Other			
good condition	no	no	no	/			
Comments: No deformation, damages or cracks were observed. Rudder flap has been observed with a 20 cm							

- - -

Notification



File Not Uploaded

Incident Reports Details Printed On: 18-Dec-2023 4/4